

Water Resources Department Drought Tools

Dwight French
Water Right Services Division Administrator
Oregon Water Resources Department







2015 Drought

- 1. How bad did it get?
- 2. How do droughts get declared?
- 3. What are the WRD drought tools?

How Bad Did It Get?

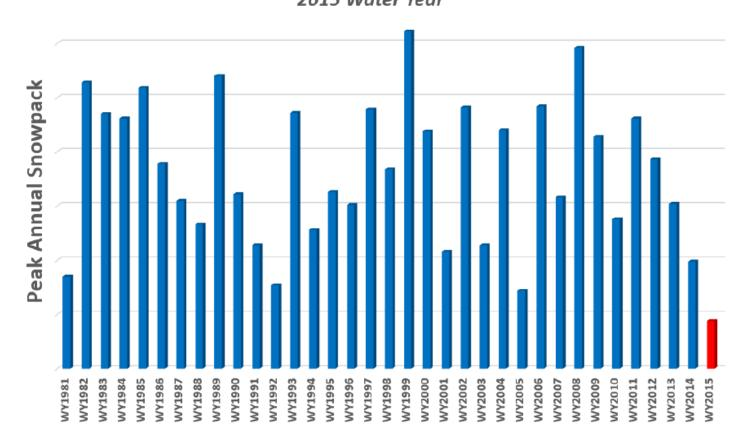
- 1. Lowest snow pack in 35 years.
- 2. May July = Warmest Ave Temp since 1895

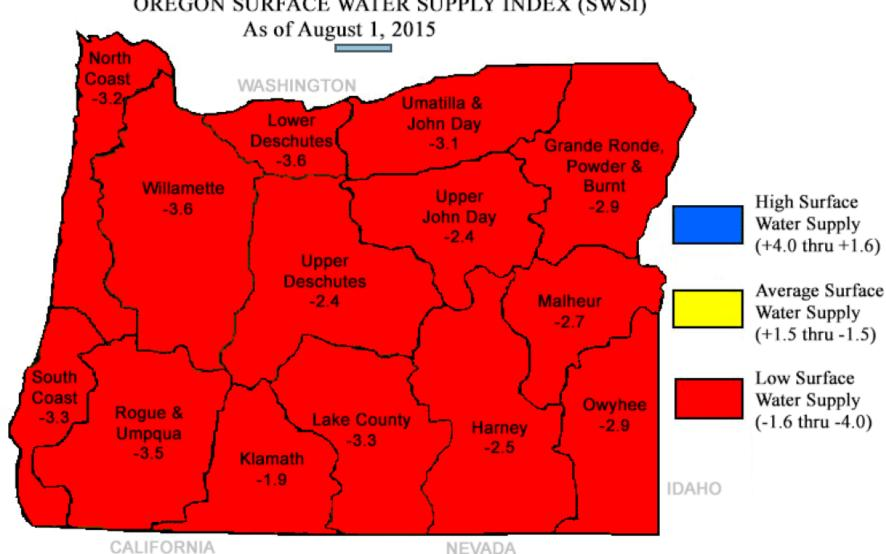
Oregon Basin Outlook Report

June 1, 2015

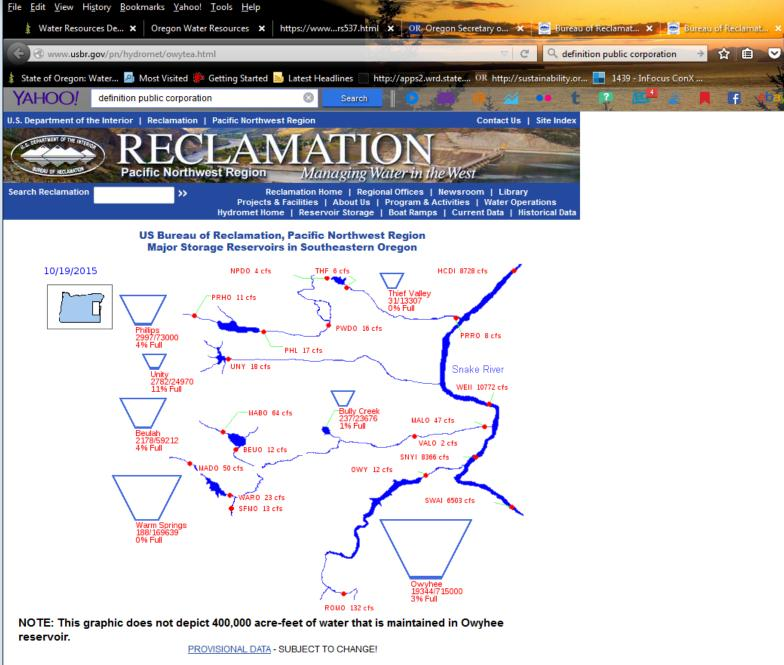
Final Report for 2015

Oregon Snowpack Lowest on Record
2015 Water Year





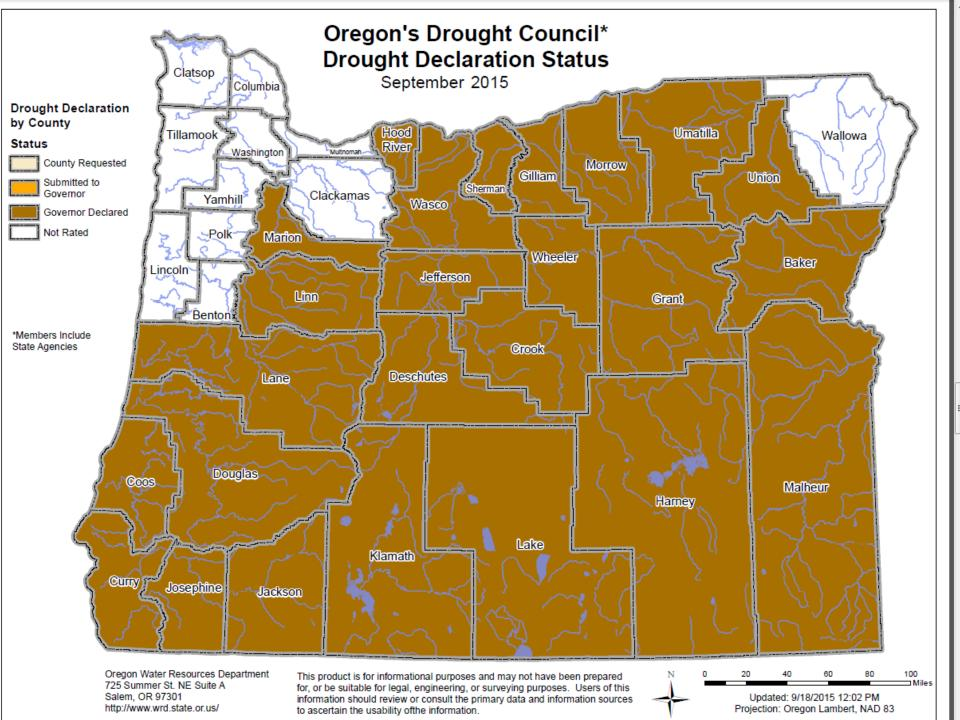
NEVADA



Bureau of Reclamat...

☆自

Average daily streamflows indicated in cubic feet per second. Reservoir levels current as of midnight on date indicated. Click on gaging stations (red dots) for streamflow hydrographs.



Process for Drought Declaration County by County

- County makes a request for state drought declaration.
- 2. Technical review by Water Availability Committee and Oregon Drought Council
- 3. If approved by the WAC and ODC, governor issues Executive Order.

Drought Tools

- 1. Only available if a drought is declared by the governor.
- 2. Irrigation season or calendar year limit.

Drought Tools

- Temporary Emergency Water Use Permit
- Temporary Transfer
- Temporary Instream Lease
- Temporary Substitution
- Special Option Agreements
- Temporary Exchange of Water
- Human Consumption or Stock Water Use Preference

ources Department



ent Drought Water Right Summary Report

County	Applications <u>Rec'd</u>	Applications <u>Denied</u>	Applications <u>Approved</u>	Acres Approved	Transfers <u>Rec'd</u>	Iransfers <u>Denied</u>	Transfers Approved
Baker	1	1			5		5
Crook	2		1	69.20	1		1
Harney	2	1		372.60	2	1	1
Jackson	0				2		2
Klamath	39	1	31	21745.80	1		1
Lake	5	1		1454.40	2		2
Lane	0				6		6
Malheur	14		13	3818.52	4		4
Morrow	1		1	32.70			
Umatilla	0				1		1
Wasco	0				1		1

Questions?

More info: www.drought.oregon.gov

http://www.oregon.gov/OWRD/pages/index.asp